#### **November 4, 2020**

#### NOTICE OF NEIGHBORHOOD MEETING

#### Dear Property Owner:

You are invited to attend a neighborhood meeting regarding an upcoming application to rezone much of NC State's Centennial Campus to the Campus Master Plan Conditional Use (CMP-CU) zoning district. The parcels subject to this request are owned by either the State of North Carolina (and allocated to NC State University) or the Board of Trustees of the Endowment Fund of North Carolina State University (jointly, the "Applicant"). Attached to this notice is a list of the parcels included in this request. Due to the number of invited participants, the Applicant will host two neighborhood meetings on November 17 and 18, 2020 from 6pm – 8pm.

The meetings will be held virtually. You can participate online via Zoom or by telephone. To participate in the Zoom online meeting:

	November 17, 2020	<b>November 18, 2020</b>
Visit:	https://zoom.us./join	https://zoom.us./join
Enter the following meeting ID:	867 3734 3323	872 3123 0817
Enter the following password:	State1	State2

# To participate by telephone:

Dial:	1 929 436 2866	1 929 436 2866
Enter the following meeting	g ID: 867 3734 3323 #	872 3123 0817 #
Enter the Participant ID:	#	#

Enter the Meeting password: 110431 # 384740 #

The presentation provided by the Applicant will be the same at each meeting. The purpose of each meeting is to provide an overview of the upcoming application and for the Applicant and its consultants to receive feedback and respond to any questions from neighbors or the general public.

Enclosed for your reference are: (1) a summary of the rezoning request; (2) an aerial photograph of the parcels; (3) a vicinity map outlining the location of the parcels; (4) a City of Raleigh zoning map; (5) a draft of the Rezoning Application cover and conditions pages; and (6) Campus Master Plan - Layout Sheet proposed in the rezoning.

The City of Raleigh requires a neighborhood meeting involving the property owners within 500 feet of the area requested for rezoning prior to the submittal of any rezoning application. Any landowner who is interested in learning more about this project is invited to attend.

Information about the rezoning process is available online; visit www.raleighnc.gov and search for "Rezoning Process." If you have further questions about the rezoning process, please contact JP Mansolf, Raleigh Planning & Development, at (919)996-2180, or by email, JP.Mansolf@raleighnc.gov.

If you have any questions about this rezoning application, please contact NC State University via email at <a href="mailto:ncstatezoning@ncsu.edu">ncstatezoning@ncsu.edu</a>.

Thank you, Jamie Schwedler

# **Summary of the Rezoning Request**

The rezoning application includes the land that makes up NC State University's Centennial Campus west of Centennial Parkway (i.e., not including the area known as the Spring Hill District). The specific property subject to this request include parcels owned by the State of North Carolina and allocated to NC State University as well as parcels owned by the Board of Trustees of the Endowment Fund of North Carolina State University (jointly, the Applicant). The planned rezoning will advance the university's three-tiered mission of teaching, research and state-wide outreach by creating a framework for future development of both university buildings and public-private partnership projects, while maintaining open spaces and campus recreation.

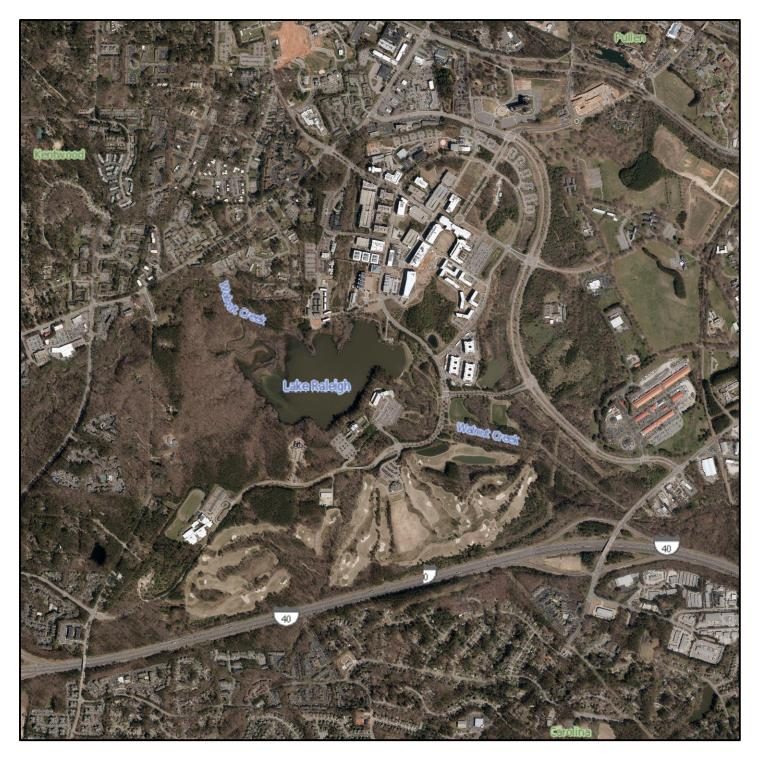
NC State University's Centennial Campus ("Centennial") was established in 1984 through an initial land allocation by then Governor James B. Hunt, Jr. and envisioned a new type of research, innovation and public-private partnership campus. The campus was originally zoned in 1988 to enable educational, research and public-private partnership activities along with residential, and recreation uses through a phased-master plan. The zoning was incrementally updated in subsequent years to add additional land to the campus, but corresponding increases to the buildable area were not made in connection with those land additions.

Over time, the City of Raleigh updated its zoning code and approach to land use regulation, revising much of the City's zoning districts in 2016 after adopting a new Unified Development Ordinance ("UDO") in 2013. The UDO provided for a new type of district specifically envisioned for large scale campus planning, the Campus Master Plan ("CMP") district.

This request seeks to update the existing zoning on Centennial to the Campus Master Plan ("CMP") district. This CMP district was designed for institutional land such as Centennial, but has not yet been applied in the City of Raleigh.

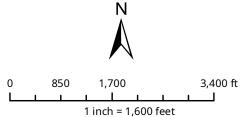
In addition to outlining proposed uses, the application includes height and square footage guidelines for various districts on the campus, maintains recreation and reinforces public connectivity to Centennial Campus, Lake Raleigh and the Lake Raleigh Woods area. The request will also translate a series of legacy zoning conditions and designations into a more modern framework envisioned by the UDO, and to update the zoning to provide a more user-friendly structure for future development on Centennial. The opportunities presented in the updated Master Plan will pave the way for NC State to continue its positive contributions to the city, the region and the state.

A website has been established to share information regarding this rezoning application, which will be updated periodically as additional information is available, and can be accessed at <a href="https://centennial.ncsu.edu/zoning">https://centennial.ncsu.edu/zoning</a>. For questions or other inquiries, please reach out via email at <a href="mailto:ncstatezoning@ncsu.edu">ncstatezoning@ncsu.edu</a>.



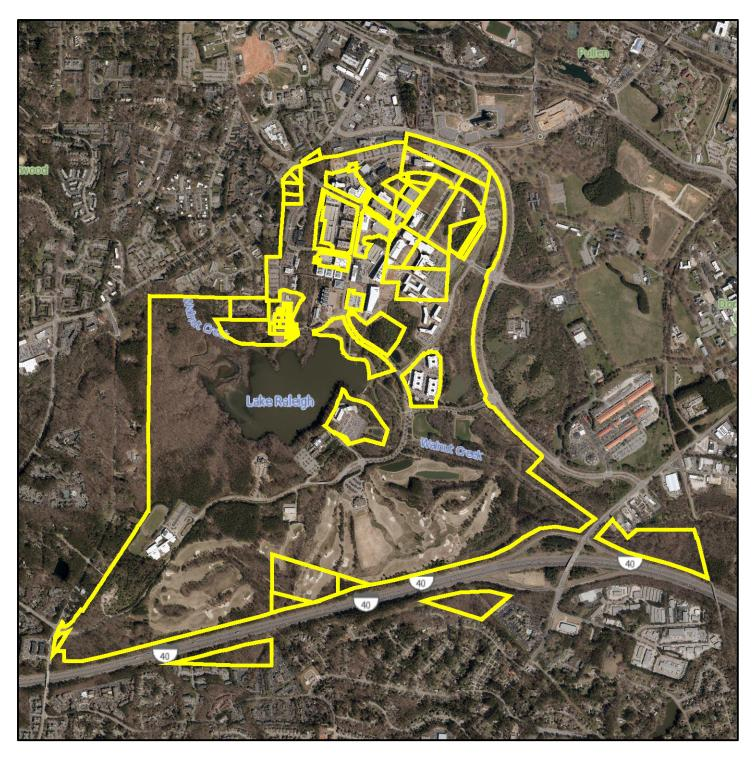
# NC State Centennial Campus Rezoning

**Aerial Map** 



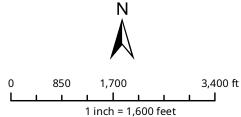
#### Disclaimer

iMaps makes every effort to produce and publish the most current and accurate information possible. However, the maps are produced for information purposes, and are **NOT** surveys. No warranties, expressed or implied , are provided for the data therein, its use, or its interpretation.



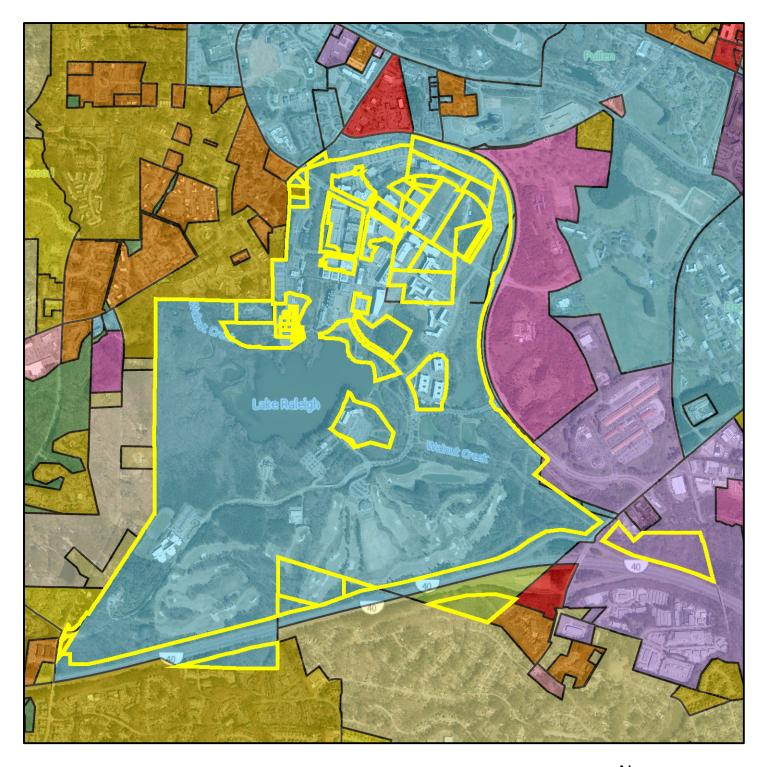
# NC State Centennial Campus Rezoning

Vicinity Map



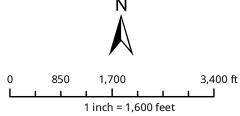
#### Disclaime

iMaps makes every effort to produce and publish the most current and accurate information possible. However, the maps are produced for information purposes, and are **NOT** surveys. No warranties, expressed or implied , are provided for the data therein, its use, or its interpretation.



# NC State Centennial Campus Rezoning

**Zoning Map** 



#### <u>Dis claimer</u>

iMaps makes every effort to produce and publish the most current and accurate information possible. However, the maps are produced for information purposes, and are **NOT** surveys. No warranties, expressed or implied , are provided for the data therein, its use, or its interpretation.

# **Rezoning Application**



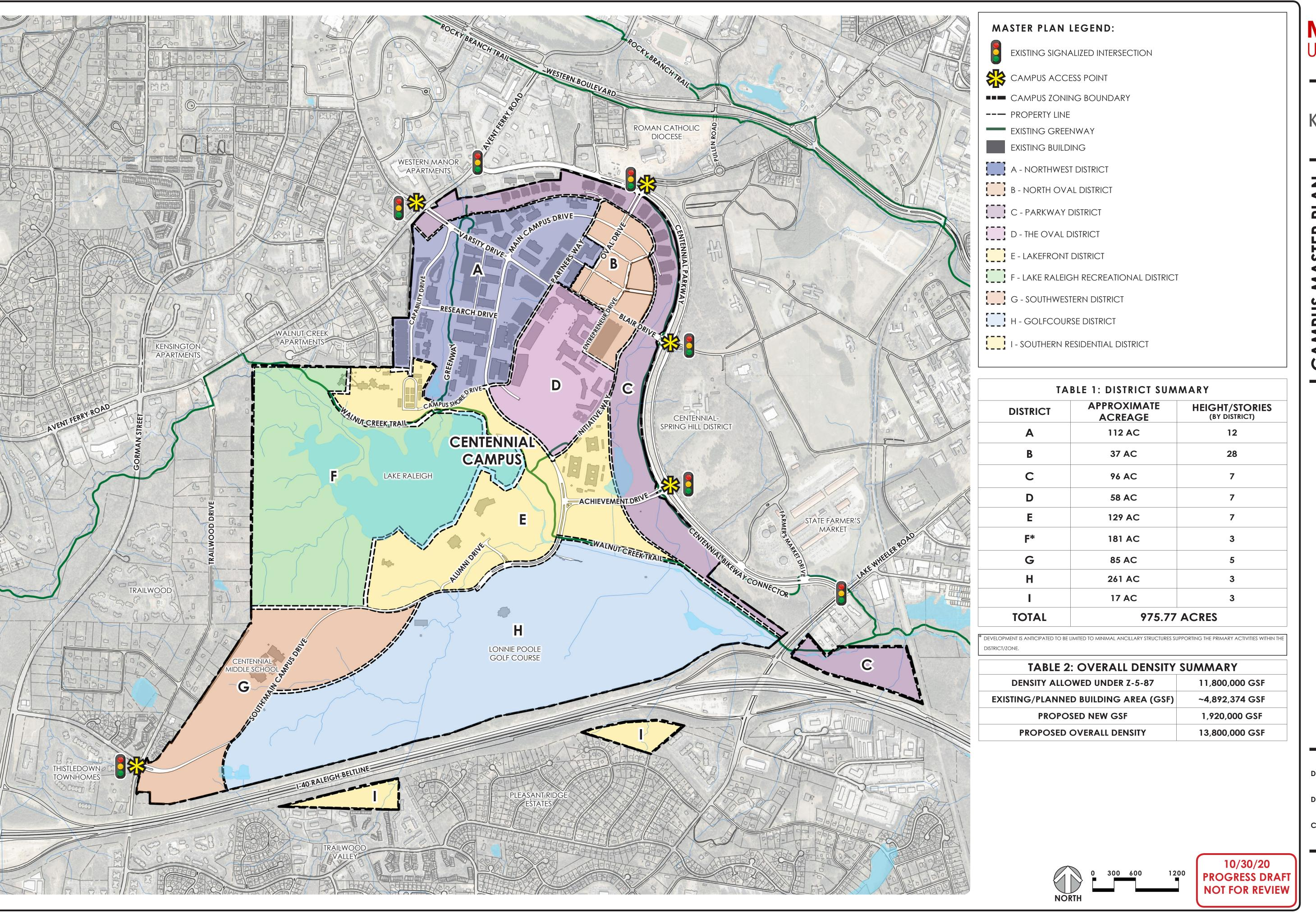


Department of City Planning | 1 Exchange Plaza, Suite 300 | Raleigh, NC 27601 | 919-996-2682

REZONING REQUEST						
☐ General Use ☐ Conditional U	al Use				OFFICE USE ONLY	
Existing Zoning Base District	Height From	ntage	Overlay(s)		_	Rezoning Case #
Proposed Zoning Base District Height Frontage Overlay(s) Click here to view the Zoning Map. Search for the address to be rezoned, then turn on the 'Zoning' and 'Overlay' layers.						
If the property has been previously rez						
GENERAL INFORMATION						
Date Dat	ate Date Amended (1)		Date Amended (2)			
Property Address						
Property PIN			Deed Reference (book/page)			
Nearest Intersection						
Property Size (acres)	For Planned Development Applications Only:	elopment lications Only:		Fotal Square Footage		
	Applications only.			otal Buildings		
Property Owner Name/Address		Phone		Fax	Fax	
		Email				
Applicant Name/Address		Phone			Fax	
		Email				
Applicant* Signature(s)		Email				

<sup>\*</sup>Please see Page 11 for information about who may submit rezoning applications. A rezoning application will not be considered complete until all required submittal components listed on the Rezoning Checklist have been received and approved.

CONDITIONAL USE DISTRICT ZONING CONDITIONS				
Zoning Case Number		OFFICE USE ONLY		
Date Submitted		Rezoning Case #		
Existing Zoning	Proposed Zoning			
Narrative of Zoning Conditions Offered				
The property owner(s) hereby offers, consents to, and agrees to abide by, if the rezoning request is approved, the conditions written above. All property owners must sign each condition page. This page may be photocopied if additional space is needed.				
Property Owner(s) Signature	Print Name			



NC STATE UNIVERSITY

Kimley » Horn

Z S S L

MPUS MASTER PLA ENTENNIAL CAMPU I NORTH CAROLIN

CK PLAN CAMP

GENERAL LAYOUT & STREET BLOCI

DESIGNED BY: MKB

DRAWN BY: VA

CHECKED BY: RLE

SHEET MP-2

# Ownership of Parcels NC State Centennial Campus Rezoning

# Parcels Owned by the State of North Carolina

Parcel 1

Property Address: 1001 Capability Drive, Raleigh, NC

PIN: 0793520723

Owner: State of North Carolina

Owner Address: State Property Office; 116 W. Jones Street, Raleigh, NC 27603-1335

Deed Book/Page: 015950/02766

Acreage: 749.9ac

Parcel 2

Property Address: 320 Greens Circle, Raleigh, NC

PIN: 0793638744

Owner: State of North Carolina

Owner Address: State Property Office; 116 W. Jones Street, Raleigh, NC 27603-1335

Deed Book/Page: 015950/02766

Acreage: 10.08ac

Parcel 3

Property Address: 1021 Main Campus Drive, Raleigh, NC

PIN: 0793556075

Owner: State of North Carolina

Owner Address: State Property Office; 116 W. Jones Street, Raleigh, NC 27603-1335

Deed Book/Page: 005490/00930

Acreage: 1.7ac

Parcel 4

Property Address: 805 Lake Raleigh Road, Raleigh, NC

PIN: 0793466765

Owner: State of North Carolina

Owner Address: State Property Office; 116 W. Jones Street, Raleigh, NC 27603-1335

Deed Book/Page: 010629/01941

Acreage: 1.08ac

Parcel 5

Property Address: 801 Lake Raleigh Road, Raleigh, NC

PIN: 0793466933

Owner: State of North Carolina

Owner Address: State Property Office; 1321 Mail Service Center, Raleigh, NC 27699-1300

Deed Book/Page: 011039/00225

Acreage: 1.36ac

Property Address: 2431 Avent Ferry Road, Raleigh, NC

PIN: 0793476019

Owner: State of North Carolina

Owner Address: State Property Office; 116 W. Jones Street, Raleigh, NC 27603-1335

Deed Book/Page: 008131/02714

Acreage: 0.68ac

#### Parcel 7

Property Address: 2425 Avent Ferry Road, Raleigh, NC

PIN: 0793477212

Owner: State of North Carolina

Owner Address: State Property Office; 116 W. Jones Street, Raleigh, NC 27603-1335

Deed Book/Page: 006459/00230

Acreage: 0.71ac

# Parcel 8

Property Address: 2303 Avent Ferry Road, Raleigh, NC

PIN: 0793479401

Owner: State of North Carolina

Owner Address: State Property Office; 116 W. Jones Street, Raleigh, NC 27603-1335

Deed Book/Page: 009439/01036

Acreage: 0.84ac

#### Parcel 9

Property Address: 0 Centennial Parkway, Raleigh, NC

PIN: 0793773403

Owner: State of North Carolina

Owner Address: State Property Office; 116 W. Jones Street, Raleigh, NC 27603-1335

Deed Book/Page: 006649/00696

Acreage: 10.66ac

#### Parcel 10

Property Address: 0 Main Campus Drive, Raleigh, NC

PIN: 0793766971

Owner: State of North Carolina

Owner Address: 1321 Mail Service Center, Raleigh, NC 27699-1300

Deed Book/Page: 013320/01380

Acreage: 3.3ac

#### Parcel 11

Property Address: 830 Main Campus Drive, Raleigh, NC

PIN: 0793679289

Owner: State of North Carolina

Owner Address: State Property Office; 116 W. Jones Street, Raleigh, NC 27603-1335

2

Deed Book/Page: 007305/00572

Acreage: 6.56ac

Property Address: 691 Initiative Way, Raleigh, NC

PIN: 0793763433

Owner: State of North Carolina

Owner Address: State Property Office; 116 W. Jones Street, Raleigh, NC 27603-1335

Deed Book/Page: 016214/02708

Acreage: 9.38ac

#### Parcel 13

Property Address: 850 Oval Drive, Raleigh, NC

PIN: 0793669642

Owner: State of North Carolina

Owner Address: 1321 Mail Service Center, Raleigh, NC 27699-1300

Deed Book/Page: 013320/01380

Acreage: 10.17ac

# Parcel 14

Property Address: 0 Centennial Parkway, Raleigh, NC

PIN: 0793677192

Owner: State of North Carolina

Owner Address: State Property Office; 1321 Mail Service Center, Raleigh, NC 27699-1300

Deed Book/Page: 016050/00200

Acreage: 1.41ac

# Parcel 15

Property Address: 914 Partners Way, Raleigh, NC

PIN: 0793666824

Owner: State of North Carolina

Owner Address: State Property Office; 116 W. Jones Street, Raleigh, NC 27603-1335

Deed Book/Page: 016214/02708

Acreage: 1.68ac

#### Parcel 16

Property Address: 851 Partners Way, Raleigh, NC

PIN: 0793665612

Owner: State of North Carolina

Owner Address: State Property Office; 116 W. Jones Street, Raleigh, NC 27603-1335

Deed Book/Page: 008430/01974

Acreage: 1.59ac

#### Parcel 17

Property Address: 911 Partners Way, Raleigh, NC

PIN: 0793654965

Owner: State of North Carolina

Owner Address: State Property Office; 116 W. Jones Street, Raleigh, NC 27603-1335

3

Deed Book/Page: 009501/01973

Acreage: 5.71ac

Property Address: 890 Oval Drive, Raleigh, NC

PIN: 0793658864

Owner: State of North Carolina

Owner Address: State Property Office; 116 E. Jones Street, Raleigh, NC 27601-1024

Deed Book/Page: 011207/00756

Acreage: 6.0ac

#### Parcel 19

Property Address: 0 Centennial Parkway, Raleigh, NC

PIN: 0793656388

Owner: State of North Carolina

Owner Address: State Property Office; 116 W. Jones Street, Raleigh, NC 27603-1335

Deed Book/Page: 008430/01974

Acreage: 11.22ac

# Parcel 20

Property Address: 0 Centennial Parkway, Raleigh, NC

PIN: 0793764149

Owner: State of North Carolina

Owner Address: State Property Office; 116 W. Jones Street, Raleigh, NC 27603-1335

Deed Book/Page: 016214/02708

Acreage: 3.73ac

# Parcel 21

Property Address: 0 Main Campus Drive, Raleigh, NC

PIN: 0793766058

Owner: State of North Carolina

Owner Address: State Property Office; 1321 Mail Service Center, Raleigh, NC 27699-1321

Deed Book/Page: 016050/00200

Acreage: 1.27ac

#### Parcel 22

Property Address: 1509 Crump Road, Raleigh, NC

PIN: 0793505396

Owner: State of North Carolina

Owner Address: State Property Office; 116 W. Jones Street, Raleigh, NC 27603-1335

Deed Book/Page: 008131/02714

Acreage: 1.83ac

#### Parcel 23

Property Address: 1501 Crump Road, Raleigh, NC

PIN: 0793407456

Owner: State of North Carolina

Owner Address: State Property Office; 116 W. Jones Street, Raleigh, NC 27603-1335

4

Deed Book/Page: 008131/02714

Acreage: 12.87ac

Property Address: 2101 Lineberry Drive, Raleigh, NC

PIN: 0793405058

Owner: State of North Carolina

Owner Address: State Property Office; 116 W. Jones Street, Raleigh, NC 27603-1335

Deed Book/Page: 008131/02714

Acreage: 2.56ac

#### Parcel 25

Property Address: 1815 Lake Wheeler Road, Raleigh, NC

PIN: 1703018050

Owner: State of North Carolina

Owner Address: State Property Office; 116 W. Jones Street, Raleigh, NC 27603-1335

Deed Book/Page: 008762/00306

Acreage: 18.67ac

# Parcel 26

Property Address: 0 Balboa Road, Raleigh, NC

PIN: 0793707101

Owner: State of North Carolina

Owner Address: State Property Office; 116 W. Jones Street, Raleigh, NC 27603-1335

Deed Book/Page: 004812/00007

Acreage: 8.33ac

# Parcel 27

Property Address: 0 Lineberry Drive, Raleigh, NC

PIN: 0792396195

Owner: State of North Carolina

Owner Address: State Property Office; 116 W. Jones Street, Raleigh, NC 27603-1335

Deed Book/Page: 000799/00082

Acreage: 8.96ac

#### Parcel 28

Property Address: 0 Varsity Drive, Raleigh, NC

PIN: 793576259

Owner: State of North Carolina

Owner Address: Department of Administration; 1321 Mail Service Center, Raleigh, NC 27699-1321

5

Deed Book/Page: 016854/01008

Acreage: 0.31ac

#### Parcel 29

Property Address: 0 Main Campus Drive, Raleigh, NC

PIN: 0793551968

Owner: State of North Carolina

Owner Address: State Property Office; 116 W. Jones Street, Raleigh, NC 27603-1335

Deed Book/Page: 011207/00756

Acreage: 2.38ac

Property Address: 739 Chappell Drive, Raleigh, NC

PIN: 0793349837

Owner: State of North Carolina

Owner Address: State Property Office; 116 W. Jones Street, Raleigh, NC 27603-1335

Deed Book/Page: 010522/00842

Acreage: 5.34ac

Phone: Email:

# Parcel 31

Property Address: 0 Trailwood Drive, Raleigh, NC

PIN: 0792097471

Owner: State of North Carolina

Owner Address: State Property Office; 1321 Mail Service Center, Raleigh, NC 27699-1321

Deed Book/Page: 016315/01391

Acreage: 0.67ac

# Ownership of Parcels NC State Centennial Campus Rezoning

# Parcels Owned by Endowment Fund of NC State University

Parcel 32

Property Address: 0 Alumni Drive, Raleigh, NC

PIN: 0793537015

Owner: Board of Trustees of the Endowment Fund of NC State University

Owner Address: NCSU Real Estate Office; Campus Box 7230, Raleigh, NC 27695-7230

Deed Book/Page: 013320/01388

Acreage: 12.2ac

Parcel 33

Property Address: 0 Main Campus Drive, Raleigh, NC

PIN: 0793547209

Owner: Board of Trustees of the Endowment Fund of NC State University

Owner Address: P.O. Box 7001, Raleigh, NC 27601

Deed Book/Page: 016214/02717

Acreage: 8.65ac

Parcel 34

Property Address: 0 Main Campus Drive, Raleigh, NC

PIN: 0793640575

Owner: Board of Trustees of the Endowment Fund of NC State University

Owner Address: P.O. Box 7001, Raleigh, NC 27601

Deed Book/Page: 016214/02717

Acreage: 8.18ac

Parcel 35

Property Address: 2401 Research Drive, Raleigh, NC

PIN: 0793553723

Owner: Board of Trustees of the Endowment Fund of NC State University

Owner Address: NCSU Real Estate Office; Campus Box 7230, Raleigh, NC 27695-7230

Deed Book/Page: 016050/00205

Acreage: 2.61ac

Parcel 36

Property Address: 0 Main Campus Drive, Raleigh, NC

PIN: 0793564332

Owner: Board of Trustees of the Endowment Fund of NC State University

Owner Address: NCSU Real Estate Office; Campus Box 7230, Raleigh, NC 27695-7230

7

Deed Book/Page: 006649/00692

Acreage: 10.21ac

Property Address: 1751 Varsity Drive, Raleigh, NC

PIN: 0793575071

Owner: Board of Trustees of the Endowment Fund of NC State University

Owner Address: P.O. Box 7001, Raleigh, NC 27601

Deed Book/Page: 009501/01978

Acreage: 5.4ac

#### Parcel 38

Property Address: 1101 Capability Drive, Raleigh, NC

PIN: 0793441658

Owner: Board of Trustees of the Endowment Fund of NC State University

Owner Address: P.O. Box 7001, Raleigh, NC 27601

Deed Book/Page: 010522/00851

Acreage: 12.61ac

# Parcel 39

Property Address: 0 Campus Shore Drive, Raleigh, NC

PIN: 0793446419

Owner: Board of Trustees of the Endowment Fund of NC State University

Owner Address: P.O. Box 7001, Raleigh, NC 27601

Deed Book/Page: 010522/00851

Acreage: 0.17ac

#### Parcel 40

Property Address: 2430 Campus Shore Drive, Raleigh, NC

PIN: 0793446630

Owner: Board of Trustees of the Endowment Fund of NC State University

Owner Address: P.O. Box 7001, Raleigh, NC 27601

Deed Book/Page: 010522/00851

Acreage: 0.17ac

#### Parcel 41

Property Address: 0 Capability Drive, Raleigh, NC

PIN: 0793444567

Owner: Board of Trustees of the Endowment Fund of NC State University

Owner Address: P.O. Box 7001, Raleigh, NC 27601

Deed Book/Page: 010522/00851

Acreage: 0.66ac

#### Parcel 42

Property Address: 0 Capability Drive, Raleigh, NC

PIN: 0793443610

Owner: Board of Trustees of the Endowment Fund of NC State University

8

Owner Address: P.O. Box 7001, Raleigh, NC 27601

Deed Book/Page: 011062/00287

Acreage: 0.31ac

Property Address: 0 Capability Drive, Raleigh, NC

PIN: 0793444608

Owner: Board of Trustees of the Endowment Fund of NC State University

Owner Address: P.O. Box 7001, Raleigh, NC 27601

Deed Book/Page: 010522/00851

Acreage: 0.2ac

#### Parcel 44

Property Address: 0 Capability Drive, Raleigh, NC

PIN: 0793445607

Owner: Board of Trustees of the Endowment Fund of NC State University

Owner Address: P.O. Box 7001, Raleigh, NC 27601

Deed Book/Page: 010522/00851

Acreage: 0.28ac

# Parcel 45

Property Address: 1231 Twin Branches Way, Raleigh, NC

PIN: 0793446701

Owner: Board of Trustees of the Endowment Fund of NC State University

Owner Address: P.O. Box 7001, Raleigh, NC 27601

Deed Book/Page: 010522/00851

Acreage: 0.12ac

# Parcel 46

Property Address: 1221 Twin Branches Way, Raleigh, NC

PIN: 0793446803

Owner: Board of Trustees of the Endowment Fund of NC State University

Owner Address: P.O. Box 7001, Raleigh, NC 27601

Deed Book/Page: 010522/00851

Acreage: 0.08ac

#### Parcel 47

Property Address: 1220 Twin Branches Way, Raleigh, NC

PIN: 0793445728

Owner: Board of Trustees of the Endowment Fund of NC State University

Owner Address: P.O. Box 7001, Raleigh, NC 27601

Deed Book/Page: 011523/01388

Acreage: 0.2ac

#### Parcel 48

Property Address: 1221 Capability Court, Raleigh, NC

PIN: 0793444729

Owner: Board of Trustees of the Endowment Fund of NC State University

9

Owner Address: P.O. Box 7001, Raleigh, NC 27601

Deed Book/Page: 015523/01388

Acreage: 0.29ac

Property Address: 0 Dry River Court, Raleigh, NC

PIN: 0793444950

Owner: Board of Trustees of the Endowment Fund of NC State University

Owner Address: P.O. Box 7001, Raleigh, NC 27601

Deed Book/Page: 010522/00851

Acreage: 0.12ac

#### Parcel 50

Property Address: 1211 Twin Branches Way, Raleigh, NC

PIN: 0793446902

Owner: Board of Trustees of the Endowment Fund of NC State University

Owner Address: P.O. Box 7001, Raleigh, NC 27601

Deed Book/Page: 010522/00851

Acreage: 0.07ac

# Parcel 51

Property Address: 1201 Twin Branches Way, Raleigh, NC

PIN: 0793445969

Owner: Board of Trustees of the Endowment Fund of NC State University

Owner Address: P.O. Box 7001, Raleigh, NC 27601

Deed Book/Page: 010522/00851

Acreage: 0.12ac

# Parcel 52

Property Address: 0 Main Campus Drive, Raleigh, NC

PIN: 0793675173

Owner: Board of Trustees of the Endowment Fund of NC State University

Owner Address: NCSU Real Estate Office; Campus Box 7230, Raleigh, NC 27695-7230

Deed Book/Page: 016854/01012

Acreage: 0.07ac

#### Parcel 53

Property Address: 0 Main Campus Drive, Raleigh, NC

PIN: 0793673092

Owner: Board of Trustees of the Endowment Fund of NC State University

Owner Address: P.O. Box 7001, Raleigh, NC 27601

Deed Book/Page: 011207/00763

Acreage: 1.77ac

#### Parcel 54

Property Address: 0 Centennial Parkway, Raleigh, NC

PIN: 0793676090

Owner: Board of Trustees of the Endowment Fund of NC State University

Owner Address: NCSU Real Estate Office; Campus Box 7230, Raleigh, NC 27695-7230

Deed Book/Page: 016854/01012

Acreage: 0.95ac

Property Address: 1811 Varsity Drive, Raleigh, NC

PIN: 0793664421

Owner: Board of Trustees of the Endowment Fund of NC State University

Owner Address: NCSU Real Estate Office; Campus Box 7230, Raleigh, NC 27695-7230

Deed Book/Page: 004371/00249

Acreage: 0.88ac

#### Parcel 56

Property Address: 0 Entrepreneur Drive, Raleigh, NC

PIN: 0793766123

Owner: Board of Trustees of the Endowment Fund of NC State University

Owner Address: P.O. Box 7001, Raleigh, NC 27601

Deed Book/Page: 011207/00763

Acreage: 0.66ac

# Parcel 57

Property Address: 1801 Varsity Drive, Raleigh, NC

PIN: 0793661601

Owner: Board of Trustees of the Endowment Fund of NC State University

Owner Address: P.O. Box 7001, Raleigh, NC 27601

Deed Book/Page: 008430/01968

Acreage: 2.62ac

#### Parcel 58

Property Address: 901 Main Campus Drive, Raleigh, NC

PIN: 0793569390

Owner: Board of Trustees of the Endowment Fund of NC State University

Owner Address: P.O. Box 7001, Raleigh, NC 27601

Deed Book/Page: 011207/00763

Acreage: 5.01ac

# Parcel 59

Property Address: 0 Alumni Drive, Raleigh, NC

PIN: 0793525707

Owner: Board of Trustees of the Endowment Fund of NC State University

Owner Address: NCSU Real Estate Office; Campus Box 7230, Raleigh, NC 27695-7230

11

Deed Book/Page: 016854/01012

Acreage: 0.21ac