#### February 22, 2021

#### NOTICE OF SECOND NEIGHBORHOOD MEETING

#### Dear Property Owner:

You are invited to attend a neighborhood meeting on March 4, 2021 from 6pm – 8pm. The purpose of the meeting is to discuss a requested rezoning of much of NC State's Centennial Campus to the Campus Master Plan Conditional Use (CMP-CU) zoning district (zoning case Z-65-20). The parcels subject to this request are owned by either the State of North Carolina (and allocated to NC State University) or the Board of Trustees of the Endowment Fund of North Carolina State University (jointly, the "Applicant"). Attached to this notice is a list of the parcels included in this request. The meeting will be held virtually. You can participate online via Zoom or by telephone. To participate in the Zoom online meeting:

Visit:	https://zoom.us./join
Enter the following meeting ID:	824 6462 7712
Enter the following password:	660017
To participate by telephone:	
Dial:	1 929 436 2866
Enter the following meeting ID:	824 6462 7712
Enter the Participant ID:	#

Enter the Meeting password:

During the meeting, the applicant will describe the nature of this rezoning request, provide updates since the first neighborhood meeting held on November 17 and 18, 2020, and respond to questions from the public. Enclosed for your reference are: (1) a summary of the rezoning request; (2) an aerial photograph of the parcels; (3) a vicinity map outlining the location of the parcels; (4) a City of Raleigh zoning map; (5) the Rezoning Application cover page; and (6) draft district and open space frameworks proposed in the rezoning.

660017

Prior to review by the Planning Commission, the City of Raleigh requires that a neighborhood meeting be held for all property owners within 1,000 feet of the area requested for rezoning. After the meeting a report will be submitted to the Raleigh Planning and Development Department. Any other person attending the meeting can submit written comments about the meeting or the request in general, but to be included in the Planning Commission agenda packet, written comments must be received at least 10 days prior to the date of the Planning Commission meeting where the case is being considered.

Information about the rezoning process is available online; visit www.raleighnc.gov and search for "Rezoning Process." If you have further questions about the rezoning process, please contact John Anagnost, Raleigh Planning & Development, at (919)996-2638, or by email, John.Anagnost@raleighnc.gov.

Information about this rezoning application can be found at <u>https://centennial.ncsu.edu/zoning</u>. If you have any questions about this rezoning application, please contact NC State University via email at ncstatezoning@ncsu.edu.

Thank you, Jamie Schwedler

#### Summary of the Rezoning Request

The rezoning application includes the land that makes up NC State University's Centennial Campus west of Centennial Parkway (i.e., not including the area known as the Spring Hill District). The specific property subject to this request include parcels owned by the State of North Carolina and allocated to NC State University as well as parcels owned by the Board of Trustees of the Endowment Fund of North Carolina State University (jointly, the Applicant). The planned rezoning will advance the university's three-tiered mission of teaching, research and state-wide outreach by creating a framework for future development of both university buildings and public-private partnership projects, while maintaining open spaces and campus recreation.


NC State University's Centennial Campus ("Centennial") was established in 1984 through an initial land allocation by then governor James B. Hunt, Jr. and envisioned a new type of research, innovation and public-private partnership campus. An additional land allocation was made by 1985 by then governor James G. Martin. The campus was originally zoned in 1988 to enable educational, research and public-private partnership activities along with residential, and recreation uses through a phased-master plan. The zoning was incrementally updated in subsequent decades to add additional land to the campus' zoning, but corresponding increases to the buildable area were not made in connection with those land additions.

Over time, the City of Raleigh updated its zoning code and approach to use regulation, revising much of the City's zoning districts in 2016 after adopting a new Uniform Development Ordinance ("UDO") in 2013. The UDO provided for a new type of district specifically envisioned for large scale campus planning, the Campus Master Plan ("CMP") district.

This request seeks to update the existing zoning on Centennial to the Campus Master Plan ("CMP") district. This CMP district was designed for institutional land such as Centennial, but has not yet been applied in the City of Raleigh.

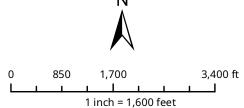
In addition to outlining broad potential uses, the application also includes height and square footage limitations for various districts on the campus, maintains recreation and reinforces public connectivity to Centennial Campus, Lake Raleigh and the Lake Raleigh Woods area. The request will modernize the campus' zoning by translating a series of legacy zoning conditions and designations to the new framework envisioned by Raleigh's UDO. The rezoning will further provide flexibility to the university to make future decisions about the development of its campus within the broadly defined zoning parameters, allowing NC State to continue its positive contributions to the city, the region and the state.

A website has been established to share information regarding this rezoning application, which will be updated periodically as additional information is available, and can be accessed at https://centennial.ncsu.edu/zoning. For questions or other inquiries, please reach out via email at ncstatezoning@ncsu.edu.



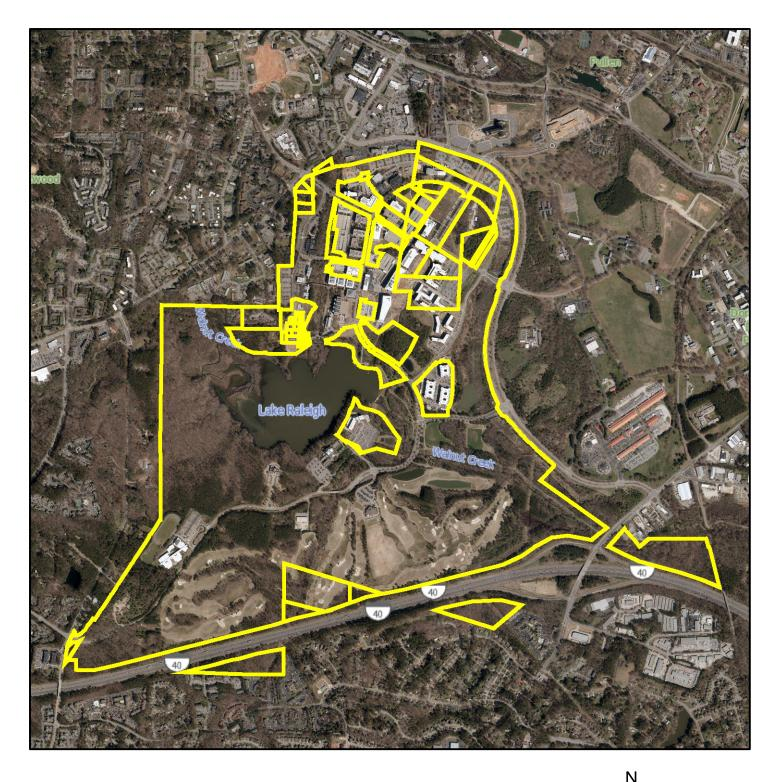
### NC State Centennial Campus Rezoning

### **Aerial Map**



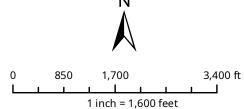
#### <u>Disclaimer</u>

iMaps makes every effort to produce and publish the most current and accurate information possible. However, the maps are produced for information purposes, and are **NOT** surveys. No warranties, expressed or implied ,are provided for the data therein, its use,or its interpretation.



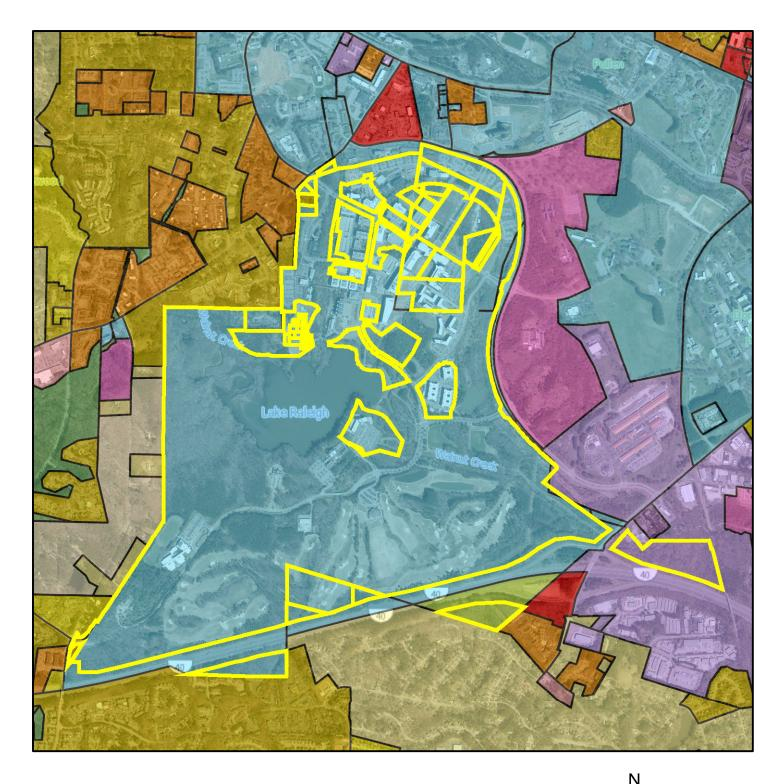
### NC State Centennial Campus Rezoning

Vicinity Map



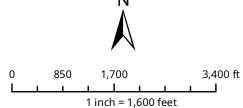
#### <u>Disclaimer</u>

iMaps makes every effort to produce and publish the most current and accurate information possible. However, the maps are produced for information purposes, and are **NOT** surveys. No warranties, expressed or implied ,are provided for the data therein, its use,or its interpretation.



# NC State Centennial Campus Rezoning

**Zoning Map** 



#### <u>Disclaimer</u>

iMaps makes every effort to produce and publish the most current and accurate information possible. However, the maps are produced for information purposes, and are **NOT** surveys. No warranties, expressed or implied ,are provided for the data therein, its use,or its interpretation.

# **Rezoning Application**

RALEIGH DEPARTMENT OF CITY PLANNING



Department of City Planning | 1 Exchange Plaza, Suite 300 | Raleigh, NC 27601 | 919-996-2682

REZONING REQUEST							
General Use Conditional U Existing Zoning Base District		Plan		Overlay(s)			OFFICE USE ONLY
Proposed Zoning Base District CMP Click here to view the Zoning Map. Search	Height F	Frontag	, ,	Overlay(s)		– layers.	Rezoning Case #
If the property has been previously rezoned, provide the rezoning case number: Z-5-1987, Z-27B-14							
	GENER	AL IN	IFORM	ATION			
Date 11/20/20 Dat	e Amended (1)			Date	Amend	ed (2)	
Property Address Multiple,	see attach	ned	, 10	01 Capa	abili	ty Drive	Э
Property PIN Multiple, see attached, 0793520723 Deed Reference (book/page) multiple							
Nearest Intersection Centenn	ial Parkwa	iy a	nd A	vent Fe	rry F	Road	
Property Size (acres) 975.77	For Planned Development Applications Only:	Total	Units		Total S	quare Footage	
		Total Parcels			Total Buildings		
116 W. Jones Street		Phone (984) 236 -0278 Fax					
		Email tim. Walton @ doa.nc.gov					
Applicant Name/Address Jamie Schwedler 301 Fayetteville Street Raleigh, NC 27601		Phor	ne <b>91</b>	9-835-45	529	Fax <b>919-</b>	834-4564
		Email jamieschwedler@parkerpoe.com					
Applicant* Signature(s)		Ema	ii tim	. Walton (	9 900	a.nc.gov	

\*Please see Page 11 for information about who may submit rezoning applications. A rezoning application will not be considered complete until all required submittal components listed on the Rezoning Checklist have been received and approved.

	CONDITIONAL USE DISTRICT ZONING CON	DITIONS
Zoning Case Number		OFFICE USE ONLY
Date Submitted		Rezoning Case #
Existing Zoning		
	Narrative of Zoning Conditions Offer	ed
	own in corresponding Master Plan, subject t 50A-392 or § 160D-913, as applicable.	o the approval requirements of

The property owner(s) hereby offers, consents to, and agrees to abide by, if the rezoning request is approved, the conditions written above. All property owners must sign each condition page. This page may be photocopied if additional space is needed. Jun Walton Print Name TIM WALTON

Property Owner(s) Signature

WWW.RALEIGHNC.GOV

**REVISION 11.15.19** 

DocuSign Envelope ID: 73F882B1-0A2B-48D6-AFA6-63BDE42DAF17

### **Rezoning Application**

RALEIGH DEPARTMENT OF CITY PLANNING

Department of City Planning | 1 Exchange Plaza, Suite 300 | Raleigh, NC 27601 | 919-996-2682

REZONING REQUEST					
General Use Conditional U	Jse 📕 Master	Plan		OFFICE USE ONLY	
Existing Zoning Base District	Height From	ntage Overlay(s)		Rezoning Case #	
Proposed Zoning Base District CMP Click here to view the Zoning Map. Search is	Ū.	Frontage Overlay(s)	vorlav' lavora		
				4.4	
If the property has been previously rez	oned, provide the rez	coning case number: Z-5-19	87, Z-27B-	-14	
	GENER				
Date 11/20/20 Dat	ate 11/20/20 Date Amended (1)		Date Amended (2)		
Property Address Multiple, see attached, 1001 Capability Drive					
Property PIN Multiple, see atta	ched, 0793520	)723 Deed Reference (book/pa	<sup>ge)</sup> multiple		
	ial Parkwa	y and Avent Fer	ry Road		
Property Size (acres) 975.77 For Planned Development Applications Only:		Total Units Total Square Footage		)	
		Total Parcels	Fotal Buildings		
Property Owner Name/Address The Board of Trustees of the Endowment Fund of North Carolina State University Charles A Maimone, Treasurer Campus Box 7472 Raleigh, NC 27695-7472		Phone 919-515-2155	Fax 919-515-5121		
		Email camaimon@ncsu.edu			
Applicant Name/Address		Phone 919-835-45	29 Fax 919-	834-4564	
Jamie Schwedler 301 Fayetteville Street					
Raleigh, NC 27601 Email jamieschwedler@parkerpoe.c			rpoe.com		
Applicant* Signature(s)	ned by: LS A Maimone 26148144F.	Email camaimon@ncsu.e	edu		

\*Please see Page 11 for information about who may submit rezoning applications. A rezoning application will not be considered complete until all required submittal components listed on the Rezoning Checklist have been received and approved.

oning Case Number				OFFICE USE ONLY	
Date Submitted				Rezoning Case #	
Existing Zoning	roposed Zoning	CMP-CU			
	Narrative of Zor	ning Conditions Off	fered		
	wn in corresponding Ma )A-392 or § 160D-913, a		t to the approv	val requirements of	
	- <u>A</u>				
- 					

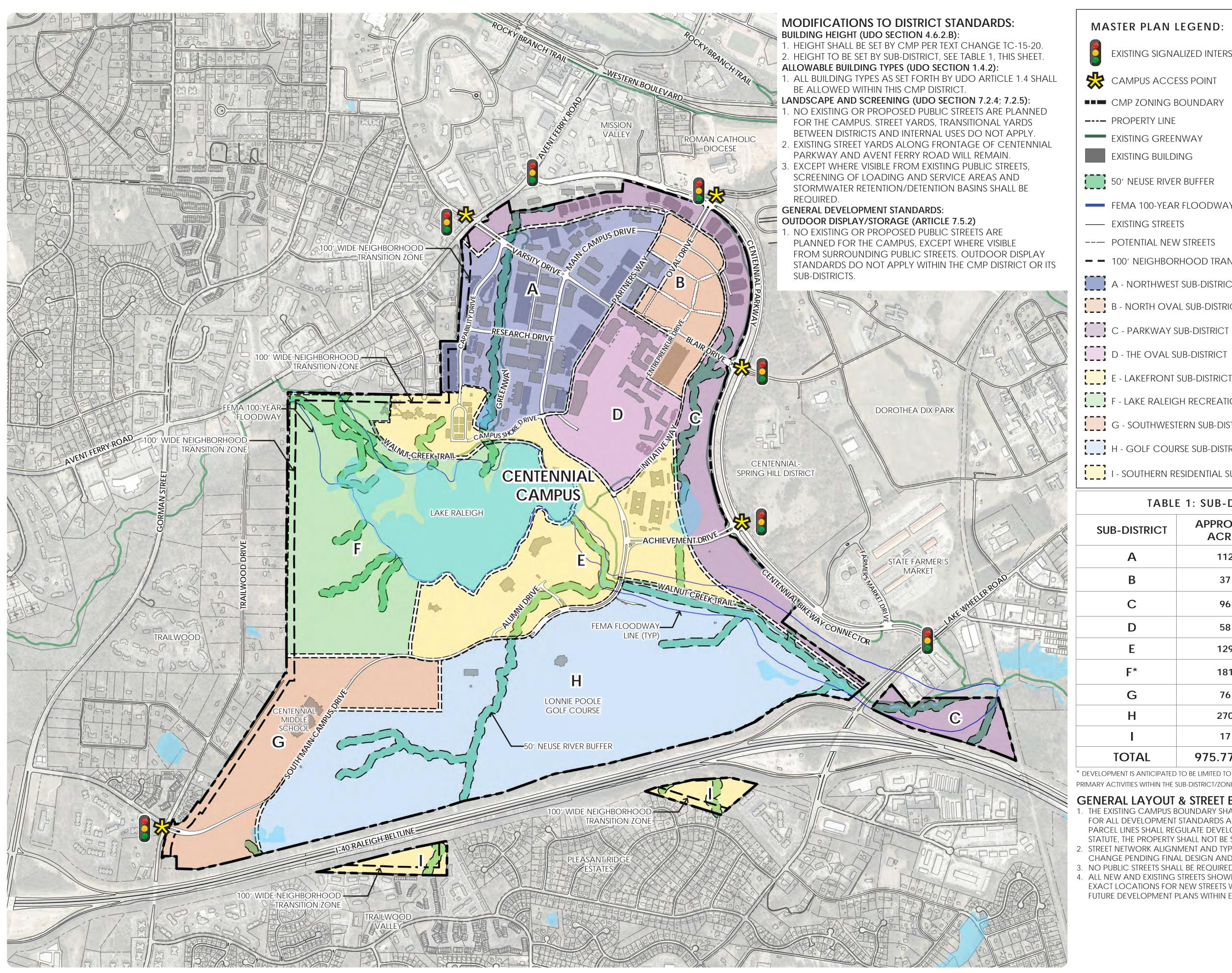
The property owner(s) hereby offers, consents to, and agrees to abide by, if the rezoning request is approved, the conditions written above. All property owners must sign each condition page. This page may be photocopied if additional space is needed.

Property Owner(s) Signature

leades & Maimone -31757C261A8144F...

DocuSigned by:

Charles A Maimone, Treasurer Print Name



### MASTER PLAN LEGEND:

EXISTING SIGNALIZED INTERSECTION

CAMPUS ACCESS POINT

CMP ZONING BOUNDARY

FEMA 100-YEAR FLOODWAY

---- POTENTIAL NEW STREETS

- 100' NEIGHBORHOOD TRANSITION ZONE

A - NORTHWEST SUB-DISTRICT

B - NORTH OVAL SUB-DISTRICT

D - THE OVAL SUB-DISTRICT

E - LAKEFRONT SUB-DISTRICT

F - LAKE RALEIGH RECREATIONAL SUB-DISTRICT

G - SOUTHWESTERN SUB-DISTRICT

H - GOLF COURSE SUB-DISTRICT

I - SOUTHERN RESIDENTIAL SUB-DISTRICT

TABLE 1: SUB-DISTRICT SUMMARY						
TRICT	APPROXIMATE ACREAGE	MAXIMUM HEIGHT/STORIES (BY SUB-DISTRICT)				
	112 AC	12				
	37 AC	28				
	96 AC	7				
	58 AC	7				
	129 AC	7				
	181 AC	3				
	76 AC	5				
	270 AC	3				
		_				

# 975.77 ACRES INCLUDED IN CMP

\* DEVELOPMENT IS ANTICIPATED TO BE LIMITED TO MINIMAL ANCILLARY STRUCTURES SUPPORTING THE PRIMARY ACTIVITIES WITHIN THE SUB-DISTRICT/ZONE.

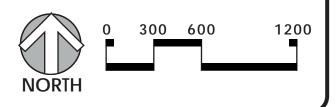
**GENERAL LAYOUT & STREET BLOCK PLAN NOTES:** 

17 AC

. THE EXISTING CAMPUS BOUNDARY SHALL BE THE REGULATING PROPERTY BOUNDARY FOR ALL DEVELOPMENT STANDARDS APPLICABLE TO THIS MASTER PLAN. NO INTERNAL PARCEL LINES SHALL REGULATE DEVELOPMENT. UNDER NORTH CAROLINA GENERAL STATUTE, THE PROPERTY SHALL NOT BE SUBJECT TO LOCAL SUBDIVISION REGULATIONS. STREET NETWORK ALIGNMENT AND TYPOLOGIES ARE PRELIMINARY AND SUBJECT TO CHANGE PENDING FINAL DESIGN AND APPROVAL.

NO PUBLIC STREETS SHALL BE REQUIRED WITHIN THE CAMPUS BOUNDARY.

ALL NEW AND EXISTING STREETS SHOWN WITHIN THE MASTER PLAN SHALL BE PRIVATE. EXACT LOCATIONS FOR NEW STREETS WILL BE DETERMINED IN CONJUNCTION WITH FUTURE DEVELOPMENT PLANS WITHIN EACH SUB-DISTRICT





# Kimley **Whorn**

AM Δ S STER **M** Ζ MPU ORT ENTEI Ζ 

Р

 $\mathbf{Y}$ 

B

STREE<sup>-</sup>

 $\infty$ 

0

GENER

Ζ 20) EMBE 20)

DESIGNED BY:	MKB
DRAWN BY:	VAO
CHECKED BY:	RLB

SHEET **MP-2** 

### **Ownership of Parcels** NC State Centennial Campus Rezoning

#### Parcels Owned by the State of North Carolina

#### Parcel 1

Property Address: 1001 Capability Drive, Raleigh, NC PIN: 0793520723 Owner: State of North Carolina Owner Address: State Property Office; 116 W. Jones Street, Raleigh, NC 27603-1335 Deed Book/Page: 015950/02766 Acreage: 749.9ac

#### Parcel 2

Property Address: 320 Greens Circle, Raleigh, NC PIN: 0793638744 Owner: State of North Carolina Owner Address: State Property Office; 116 W. Jones Street, Raleigh, NC 27603-1335 Deed Book/Page: 015950/02766 Acreage: 10.08ac

#### Parcel 3

Property Address: 1021 Main Campus Drive, Raleigh, NC PIN: 0793556075 Owner: State of North Carolina Owner Address: State Property Office; 116 W. Jones Street, Raleigh, NC 27603-1335 Deed Book/Page: 005490/00930 Acreage: 1.7ac

#### Parcel 4

Property Address: 805 Lake Raleigh Road, Raleigh, NC PIN: 0793466765 Owner: State of North Carolina Owner Address: State Property Office; 116 W. Jones Street, Raleigh, NC 27603-1335 Deed Book/Page: 010629/01941 Acreage: 1.08ac

#### Parcel 5

Property Address: 801 Lake Raleigh Road, Raleigh, NC PIN: 0793466933 Owner: State of North Carolina Owner Address: State Property Office; 1321 Mail Service Center, Raleigh, NC 27699-1300 Deed Book/Page: 011039/00225 Acreage: 1.36ac

Property Address: 2431 Avent Ferry Road, Raleigh, NC PIN: 0793476019 Owner: State of North Carolina Owner Address: State Property Office; 116 W. Jones Street, Raleigh, NC 27603-1335 Deed Book/Page: 008131/02714 Acreage: 0.68ac

#### Parcel 7

Property Address: 2425 Avent Ferry Road, Raleigh, NC PIN: 0793477212 Owner: State of North Carolina Owner Address: State Property Office; 116 W. Jones Street, Raleigh, NC 27603-1335 Deed Book/Page: 006459/00230 Acreage: 0.71ac

#### Parcel 8

Property Address: 2303 Avent Ferry Road, Raleigh, NC PIN: 0793479401 Owner: State of North Carolina Owner Address: State Property Office; 116 W. Jones Street, Raleigh, NC 27603-1335 Deed Book/Page: 009439/01036 Acreage: 0.84ac

#### Parcel 9

Property Address: 0 Centennial Parkway, Raleigh, NC PIN: 0793773403 Owner: State of North Carolina Owner Address: State Property Office; 116 W. Jones Street, Raleigh, NC 27603-1335 Deed Book/Page: 006649/00696 Acreage: 10.66ac

#### Parcel 10

Property Address: 0 Main Campus Drive, Raleigh, NC PIN: 0793766971 Owner: State of North Carolina Owner Address: 1321 Mail Service Center, Raleigh, NC 27699-1300 Deed Book/Page: 013320/01380 Acreage: 3.3ac

#### Parcel 11

Property Address: 830 Main Campus Drive, Raleigh, NC PIN: 0793679289 Owner: State of North Carolina Owner Address: State Property Office; 116 W. Jones Street, Raleigh, NC 27603-1335 Deed Book/Page: 007305/00572 Acreage: 6.56ac

Property Address: 691 Initiative Way, Raleigh, NC PIN: 0793763433 Owner: State of North Carolina Owner Address: State Property Office; 116 W. Jones Street, Raleigh, NC 27603-1335 Deed Book/Page: 016214/02708 Acreage: 9.38ac

#### Parcel 13

Property Address: 850 Oval Drive, Raleigh, NC PIN: 0793669642 Owner: State of North Carolina Owner Address: 1321 Mail Service Center, Raleigh, NC 27699-1300 Deed Book/Page: 013320/01380 Acreage: 10.17ac

#### Parcel 14

Property Address: 0 Centennial Parkway, Raleigh, NC PIN: 0793677192 Owner: State of North Carolina Owner Address: State Property Office; 1321 Mail Service Center, Raleigh, NC 27699-1300 Deed Book/Page: 016050/00200 Acreage: 1.41ac

#### Parcel 15

Property Address: 914 Partners Way, Raleigh, NC PIN: 0793666824 Owner: State of North Carolina Owner Address: State Property Office; 116 W. Jones Street, Raleigh, NC 27603-1335 Deed Book/Page: 016214/02708 Acreage: 1.68ac

#### Parcel 16

Property Address: 851 Partners Way, Raleigh, NC PIN: 0793665612 Owner: State of North Carolina Owner Address: State Property Office; 116 W. Jones Street, Raleigh, NC 27603-1335 Deed Book/Page: 008430/01974 Acreage: 1.59ac

#### Parcel 17

Property Address: 911 Partners Way, Raleigh, NC PIN: 0793654965 Owner: State of North Carolina Owner Address: State Property Office; 116 W. Jones Street, Raleigh, NC 27603-1335 Deed Book/Page: 009501/01973 Acreage: 5.71ac

Property Address: 890 Oval Drive, Raleigh, NC PIN: 0793658864 Owner: State of North Carolina Owner Address: State Property Office; 116 E. Jones Street, Raleigh, NC 27601-1024 Deed Book/Page: 011207/00756 Acreage: 6.0ac

#### Parcel 19

Property Address: 0 Centennial Parkway, Raleigh, NC PIN: 0793656388 Owner: State of North Carolina Owner Address: State Property Office; 116 W. Jones Street, Raleigh, NC 27603-1335 Deed Book/Page: 008430/01974 Acreage: 11.22ac

#### Parcel 20

Property Address: 0 Centennial Parkway, Raleigh, NC PIN: 0793764149 Owner: State of North Carolina Owner Address: State Property Office; 116 W. Jones Street, Raleigh, NC 27603-1335 Deed Book/Page: 016214/02708 Acreage: 3.73ac

#### Parcel 21

Property Address: 0 Main Campus Drive, Raleigh, NC PIN: 0793766058 Owner: State of North Carolina Owner Address: State Property Office; 1321 Mail Service Center, Raleigh, NC 27699-1321 Deed Book/Page: 016050/00200 Acreage: 1.27ac

#### Parcel 22

Property Address: 1509 Crump Road, Raleigh, NC PIN: 0793505396 Owner: State of North Carolina Owner Address: State Property Office; 116 W. Jones Street, Raleigh, NC 27603-1335 Deed Book/Page: 008131/02714 Acreage: 1.83ac

#### Parcel 23

Property Address: 1501 Crump Road, Raleigh, NC PIN: 0793407456 Owner: State of North Carolina Owner Address: State Property Office; 116 W. Jones Street, Raleigh, NC 27603-1335 Deed Book/Page: 008131/02714 Acreage: 12.87ac

Property Address: 2101 Lineberry Drive, Raleigh, NC PIN: 0793405058 Owner: State of North Carolina Owner Address: State Property Office; 116 W. Jones Street, Raleigh, NC 27603-1335 Deed Book/Page: 008131/02714 Acreage: 2.56ac

#### Parcel 25

Property Address: 1815 Lake Wheeler Road, Raleigh, NC PIN: 1703018050 Owner: State of North Carolina Owner Address: State Property Office; 116 W. Jones Street, Raleigh, NC 27603-1335 Deed Book/Page: 008762/00306 Acreage: 18.67ac

#### Parcel 26

Property Address: 0 Balboa Road, Raleigh, NC PIN: 0793707101 Owner: State of North Carolina Owner Address: State Property Office; 116 W. Jones Street, Raleigh, NC 27603-1335 Deed Book/Page: 004812/00007 Acreage: 8.33ac

#### Parcel 27

Property Address: 0 Lineberry Drive, Raleigh, NC PIN: 0792396195 Owner: State of North Carolina Owner Address: State Property Office; 116 W. Jones Street, Raleigh, NC 27603-1335 Deed Book/Page: 000799/00082 Acreage: 8.96ac

#### Parcel 28

Property Address: 0 Varsity Drive, Raleigh, NC PIN: 793576259 Owner: State of North Carolina Owner Address: Department of Administration; 1321 Mail Service Center, Raleigh, NC 27699-1321 Deed Book/Page: 016854/01008 Acreage: 0.31ac

#### Parcel 29

Property Address: 0 Main Campus Drive, Raleigh, NC PIN: 0793551968 Owner: State of North Carolina Owner Address: State Property Office; 116 W. Jones Street, Raleigh, NC 27603-1335 Deed Book/Page: 011207/00756 Acreage: 2.38ac

Property Address: 739 Chappell Drive, Raleigh, NC PIN: 0793349837 Owner: State of North Carolina Owner Address: State Property Office; 116 W. Jones Street, Raleigh, NC 27603-1335 Deed Book/Page: 010522/00842 Acreage: 5.34ac Phone: Email:

#### Parcel 31

Property Address: 0 Trailwood Drive, Raleigh, NC PIN: 0792097471 Owner: State of North Carolina Owner Address: State Property Office; 1321 Mail Service Center, Raleigh, NC 27699-1321 Deed Book/Page: 016315/01391 Acreage: 0.67ac

### **Ownership of Parcels** NC State Centennial Campus Rezoning

#### Parcels Owned by Endowment Fund of NC State University

#### Parcel 32

Property Address: 0 Alumni Drive, Raleigh, NC PIN: 0793537015 Owner: Board of Trustees of the Endowment Fund of NC State University Owner Address: NCSU Real Estate Office; Campus Box 7230, Raleigh, NC 27695-7230 Deed Book/Page: 013320/01388 Acreage: 12.2ac

#### Parcel 33

Property Address: 0 Main Campus Drive, Raleigh, NC PIN: 0793547209 Owner: Board of Trustees of the Endowment Fund of NC State University Owner Address: P.O. Box 7001, Raleigh, NC 27601 Deed Book/Page: 016214/02717 Acreage: 8.65ac

#### Parcel 34

Property Address: 0 Main Campus Drive, Raleigh, NC PIN: 0793640575 Owner: Board of Trustees of the Endowment Fund of NC State University Owner Address: P.O. Box 7001, Raleigh, NC 27601 Deed Book/Page: 016214/02717 Acreage: 8.18ac

#### Parcel 35

Property Address: 2401 Research Drive, Raleigh, NC PIN: 0793553723 Owner: Board of Trustees of the Endowment Fund of NC State University Owner Address: NCSU Real Estate Office; Campus Box 7230, Raleigh, NC 27695-7230 Deed Book/Page: 016050/00205 Acreage: 2.61ac

#### Parcel 36

Property Address: 0 Main Campus Drive, Raleigh, NC PIN: 0793564332 Owner: Board of Trustees of the Endowment Fund of NC State University Owner Address: NCSU Real Estate Office; Campus Box 7230, Raleigh, NC 27695-7230 Deed Book/Page: 006649/00692 Acreage: 10.21ac

Property Address: 1751 Varsity Drive, Raleigh, NC PIN: 0793575071 Owner: Board of Trustees of the Endowment Fund of NC State University Owner Address: P.O. Box 7001, Raleigh, NC 27601 Deed Book/Page: 009501/01978 Acreage: 5.4ac

#### Parcel 38

Property Address: 1101 Capability Drive, Raleigh, NC PIN: 0793441658 Owner: Board of Trustees of the Endowment Fund of NC State University Owner Address: P.O. Box 7001, Raleigh, NC 27601 Deed Book/Page: 010522/00851 Acreage: 12.61ac

#### Parcel 39

Property Address: 0 Campus Shore Drive, Raleigh, NC PIN: 0793446419 Owner: Board of Trustees of the Endowment Fund of NC State University Owner Address: P.O. Box 7001, Raleigh, NC 27601 Deed Book/Page: 010522/00851 Acreage: 0.17ac

#### Parcel 40

Property Address: 2430 Campus Shore Drive, Raleigh, NC PIN: 0793446630 Owner: Board of Trustees of the Endowment Fund of NC State University Owner Address: P.O. Box 7001, Raleigh, NC 27601 Deed Book/Page: 010522/00851 Acreage: 0.17ac

#### Parcel 41

Property Address: 0 Capability Drive, Raleigh, NC PIN: 0793444567 Owner: Board of Trustees of the Endowment Fund of NC State University Owner Address: P.O. Box 7001, Raleigh, NC 27601 Deed Book/Page: 010522/00851 Acreage: 0.66ac

#### Parcel 42

Property Address: 0 Capability Drive, Raleigh, NC PIN: 0793443610 Owner: Board of Trustees of the Endowment Fund of NC State University Owner Address: P.O. Box 7001, Raleigh, NC 27601 Deed Book/Page: 011062/00287 Acreage: 0.31ac

Property Address: 0 Capability Drive, Raleigh, NC PIN: 0793444608 Owner: Board of Trustees of the Endowment Fund of NC State University Owner Address: P.O. Box 7001, Raleigh, NC 27601 Deed Book/Page: 010522/00851 Acreage: 0.2ac

#### Parcel 44

Property Address: 0 Capability Drive, Raleigh, NC PIN: 0793445607 Owner: Board of Trustees of the Endowment Fund of NC State University Owner Address: P.O. Box 7001, Raleigh, NC 27601 Deed Book/Page: 010522/00851 Acreage: 0.28ac

#### Parcel 45

Property Address: 1231 Twin Branches Way, Raleigh, NC PIN: 0793446701 Owner: Board of Trustees of the Endowment Fund of NC State University Owner Address: P.O. Box 7001, Raleigh, NC 27601 Deed Book/Page: 010522/00851 Acreage: 0.12ac

#### Parcel 46

Property Address: 1221 Twin Branches Way, Raleigh, NC PIN: 0793446803 Owner: Board of Trustees of the Endowment Fund of NC State University Owner Address: P.O. Box 7001, Raleigh, NC 27601 Deed Book/Page: 010522/00851 Acreage: 0.08ac

#### Parcel 47

Property Address: 1220 Twin Branches Way, Raleigh, NC PIN: 0793445728 Owner: Board of Trustees of the Endowment Fund of NC State University Owner Address: P.O. Box 7001, Raleigh, NC 27601 Deed Book/Page: 011523/01388 Acreage: 0.2ac

#### Parcel 48

Property Address: 1221 Capability Court, Raleigh, NC PIN: 0793444729 Owner: Board of Trustees of the Endowment Fund of NC State University Owner Address: P.O. Box 7001, Raleigh, NC 27601 Deed Book/Page: 015523/01388 Acreage: 0.29ac

Property Address: 0 Dry River Court, Raleigh, NC PIN: 0793444950 Owner: Board of Trustees of the Endowment Fund of NC State University Owner Address: P.O. Box 7001, Raleigh, NC 27601 Deed Book/Page: 010522/00851 Acreage: 0.12ac

#### Parcel 50

Property Address: 1211 Twin Branches Way, Raleigh, NC PIN: 0793446902 Owner: Board of Trustees of the Endowment Fund of NC State University Owner Address: P.O. Box 7001, Raleigh, NC 27601 Deed Book/Page: 010522/00851 Acreage: 0.07ac

#### Parcel 51

Property Address: 1201 Twin Branches Way, Raleigh, NC PIN: 0793445969 Owner: Board of Trustees of the Endowment Fund of NC State University Owner Address: P.O. Box 7001, Raleigh, NC 27601 Deed Book/Page: 010522/00851 Acreage: 0.12ac

#### Parcel 52

Property Address: 0 Main Campus Drive, Raleigh, NC PIN: 0793675173 Owner: Board of Trustees of the Endowment Fund of NC State University Owner Address: NCSU Real Estate Office; Campus Box 7230, Raleigh, NC 27695-7230 Deed Book/Page: 016854/01012 Acreage: 0.07ac

#### Parcel 53

Property Address: 0 Main Campus Drive, Raleigh, NC PIN: 0793673092 Owner: Board of Trustees of the Endowment Fund of NC State University Owner Address: P.O. Box 7001, Raleigh, NC 27601 Deed Book/Page: 011207/00763 Acreage: 1.77ac

#### Parcel 54

Property Address: 0 Centennial Parkway, Raleigh, NC PIN: 0793676090 Owner: Board of Trustees of the Endowment Fund of NC State University Owner Address: NCSU Real Estate Office; Campus Box 7230, Raleigh, NC 27695-7230 Deed Book/Page: 016854/01012 Acreage: 0.95ac

Property Address: 1811 Varsity Drive, Raleigh, NC PIN: 0793664421 Owner: Board of Trustees of the Endowment Fund of NC State University Owner Address: NCSU Real Estate Office; Campus Box 7230, Raleigh, NC 27695-7230 Deed Book/Page: 004371/00249 Acreage: 0.88ac

#### Parcel 56

Property Address: 0 Entrepreneur Drive, Raleigh, NC PIN: 0793766123 Owner: Board of Trustees of the Endowment Fund of NC State University Owner Address: P.O. Box 7001, Raleigh, NC 27601 Deed Book/Page: 011207/00763 Acreage: 0.66ac

#### Parcel 57

Property Address: 1801 Varsity Drive, Raleigh, NC PIN: 0793661601 Owner: Board of Trustees of the Endowment Fund of NC State University Owner Address: P.O. Box 7001, Raleigh, NC 27601 Deed Book/Page: 008430/01968 Acreage: 2.62ac

#### Parcel 58

Property Address: 901 Main Campus Drive, Raleigh, NC PIN: 0793569390 Owner: Board of Trustees of the Endowment Fund of NC State University Owner Address: P.O. Box 7001, Raleigh, NC 27601 Deed Book/Page: 011207/00763 Acreage: 5.01ac

#### Parcel 59

Property Address: 0 Alumni Drive, Raleigh, NC PIN: 0793525707 Owner: Board of Trustees of the Endowment Fund of NC State University Owner Address: NCSU Real Estate Office; Campus Box 7230, Raleigh, NC 27695-7230 Deed Book/Page: 016854/01012 Acreage: 0.21ac